## **TINKER CREEK GREENWAY EXTENSION**

## **CONCEPTUAL LAYOUT**



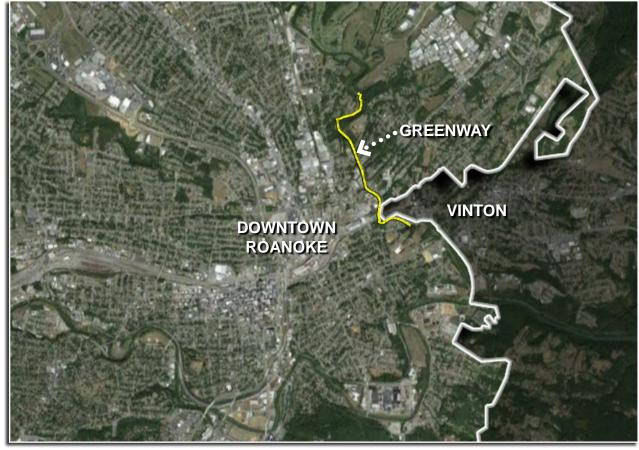
Prepared by:

Roanoke Parks and Recreation Planning
01/16/17

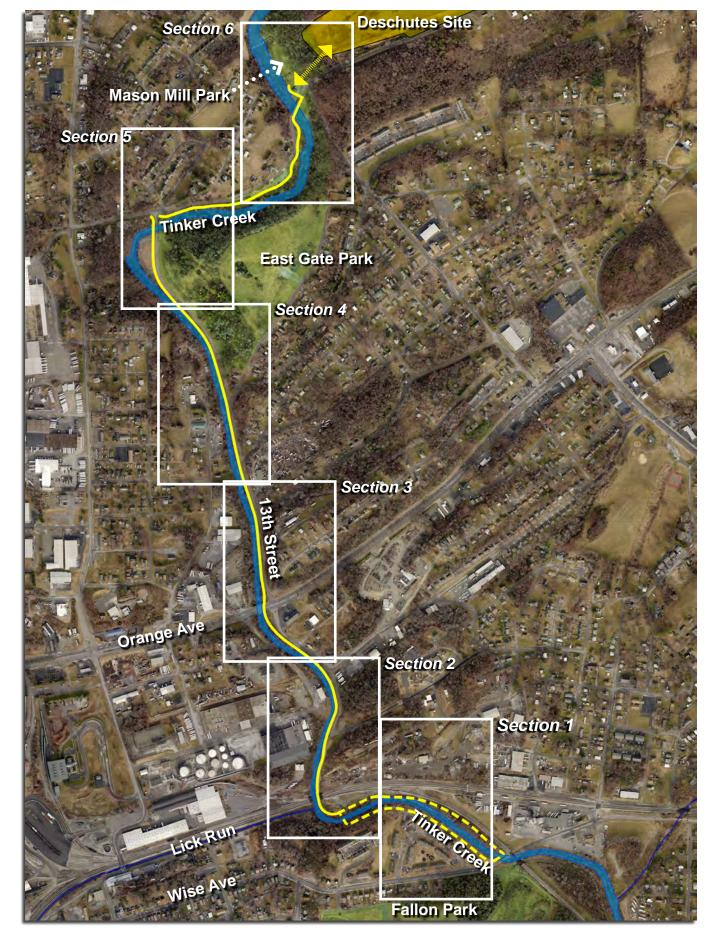


## **TINKER CREEK GREENWAY EXTENSION**

- Connects Fallon Park trailhead to Mason Mill Park and the Deschutes site
- Trail width- 10'
- Materials- asphalt and concrete (bridge crossings)
- Located in the Tinker Creek floodway
- Total new greenway length- 2 miles

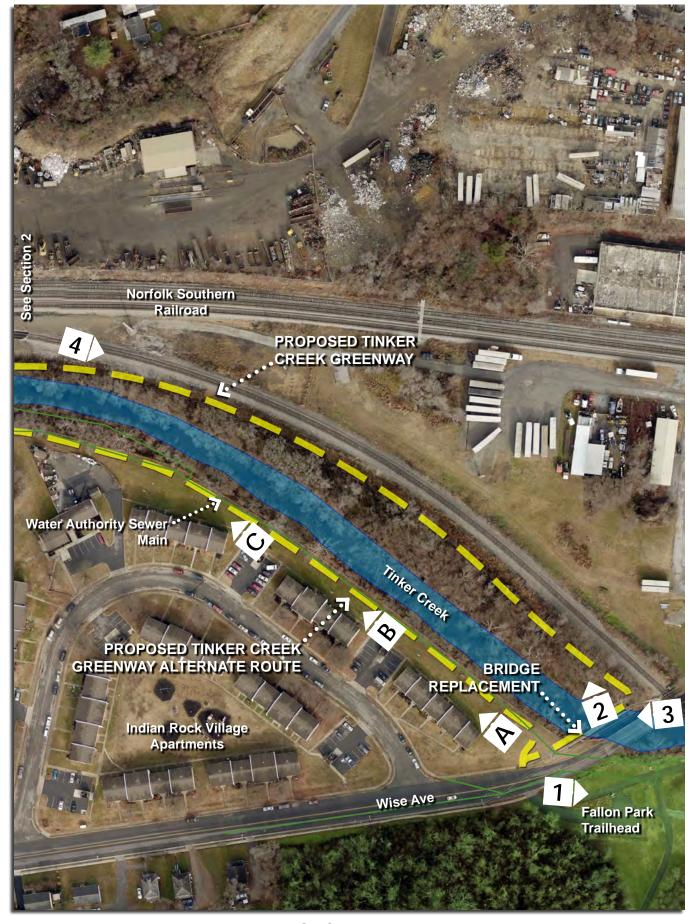


SITE CONTEXT



**OVERALL PLAN** 

Tinker Creek Greenway Extension 01/16/17 2


















**SECTION ONE** 





**NEW/ REPLACEMENT BRIDGE CHARACTER** 

















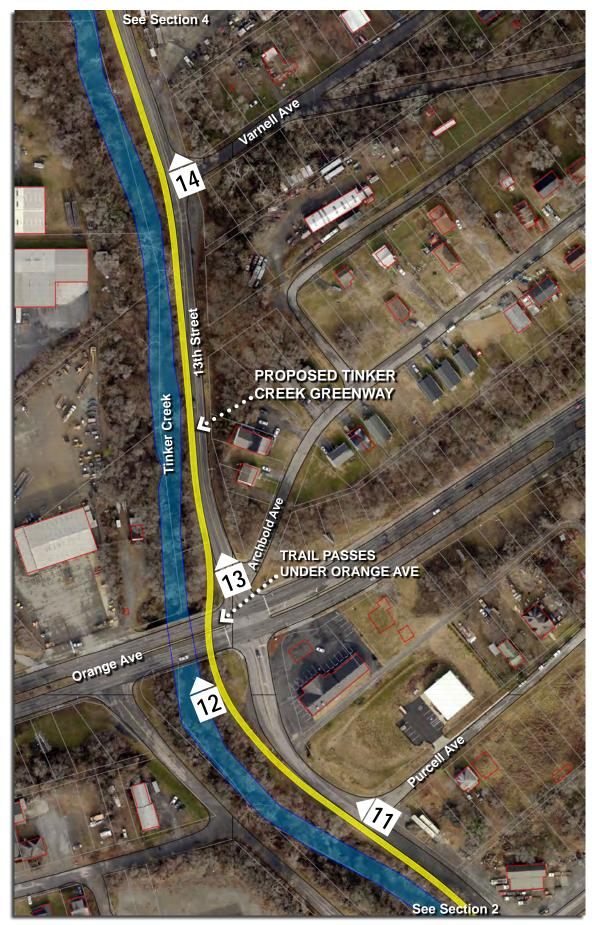
**SITE PHOTOS** 

**SECTION TWO** 





CREEK EDGE CHARACTER AT CRITICAL SLOPE CONDITIONS



11 13

SITE PHOTOS

**SECTION THREE** 






SITE PHOTOS

17

15





**ROAD EDGE CHARACTER** 



18







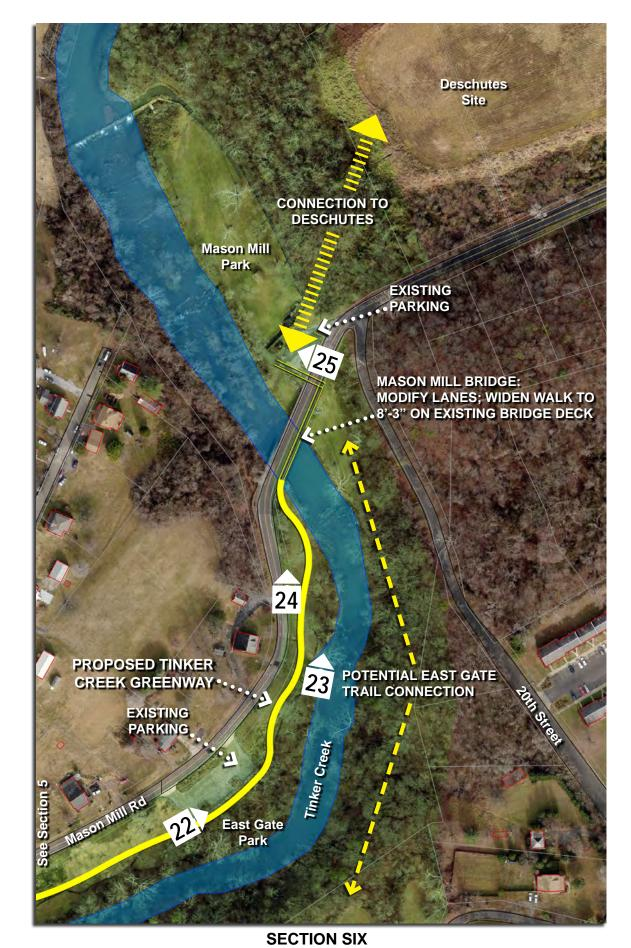
**SECTION FIVE** 





13th Street Bridge Mason Mill Bridge

POTENTIAL BRIDGE MODIFICATIONS FOR TRAIL CROSSINGS




22








**SITE PHOTOS** 





TRAIL CHARACTER- MASON MILL AND EAST GATE PARKS